# Memorandum to the City of Markham Committee of Adjustment July 28, 2021

File: A/047/21

Address: 12 Wignall Crescent – Markham, ON

Applicant: Ying Shuo Liu

Agent: AND Architecture Inc. (Sam Wu)

Hearing Date: August 11, 2021

The following comments are provided on behalf of the East Team. The applicant is requesting relief from the following "Residential One (R1)" zone requirements under Bylaw 1229, as amended, as it relates to a two-storey detached dwelling. The requested variance is to permit:

#### a) By-law 99-90, Section 1.2 (vi):

a maximum floor area ratio of 49.90%, whereas the By-law allows a maximum floor area ratio of 45.0%.

#### **BACKGROUND**

This application was deferred sine die by the Committee of Adjustment ("the Committee") at the initial hearing on June 9, 2021 to give the applicant time to address concerns noted in the minutes extract relating to the initial floor area ratio variance request of 54.03% (Appendix "D").

#### COMMENTS

The applicant submitted revised drawings on June 23, 2021, and reduced the variance request to permit a maximum floor area ratio of 49.90%. The variance will facilitate the construction of a two-storey detached dwelling with a floor area of 362.14 m² (3,898.0 ft²). This is an increase of 35.48 m² (381.86 ft²) from the maximum floor area permitted by the By-law, and a reduction of 30.10 m² (324.0 ft²) from the applicant's initial proposal.

The applicant is proposing a house with a smaller building footprint from their initial proposal, which incorporates new elements such as stepping back the second storey. All building setbacks and height are complied with minimizing any potential impact on adjacent properties. Staff are of the opinion that the proposed infill development would be appropriate for the site.

### **Zoning Preliminary Review (ZPR) Not Undertaken**

A new ZPR was not completed for the revised drawings. It is the applicant's responsibility to ensure that the application has accurately identified all of the variances to the Zoning By-law required for the proposed development. If the variance request in this application contains errors, or if the need for additional variances is identified at the Building Permit stage, further variance application(s) may be required to address any non-compliances with the Zoning By-law.

#### **PUBLIC INPUT SUMMARY**

No new written submissions were received as of July 28, 2021. Staff note that additional information may be received after the writing of the report, and the Secretary-Treasurer will provide information on this at the meeting.

#### **CONCLUSION**

Planning staff have reviewed the application, and remain of the opinion that the proposed development would be compatible with respect to its permitted scale, size, and use. Staff recommend that the Committee satisfy themselves as to whether the requested variance meets the four tests under Section 45(1) of the *Planning Act, R.S.O. 1990, c. P.13, as amended*, and that public input be considered in reaching a decision.

The onus is ultimately on the applicant to demonstrate why they should be granted relief from the requirements of the zoning by-law, and how they satisfy the tests of the *Planning Act* required for the granting of minor variances.

Please see Appendix "A" for conditions to be attached to any approval of this application.

#### **APPENDICES**

Appendix "A" – Conditions of Approval

Appendix "B" – Plans

Appendix "C" – Staff Report: May 31, 2021 Appendix "D" – Minutes Extract: June 9, 2021

PREPARED BY:

Aleks Todorovski, Planner, Zoning and Special Projects

REVIEWED BY:

Stacia Muradali, Development Manager, East District

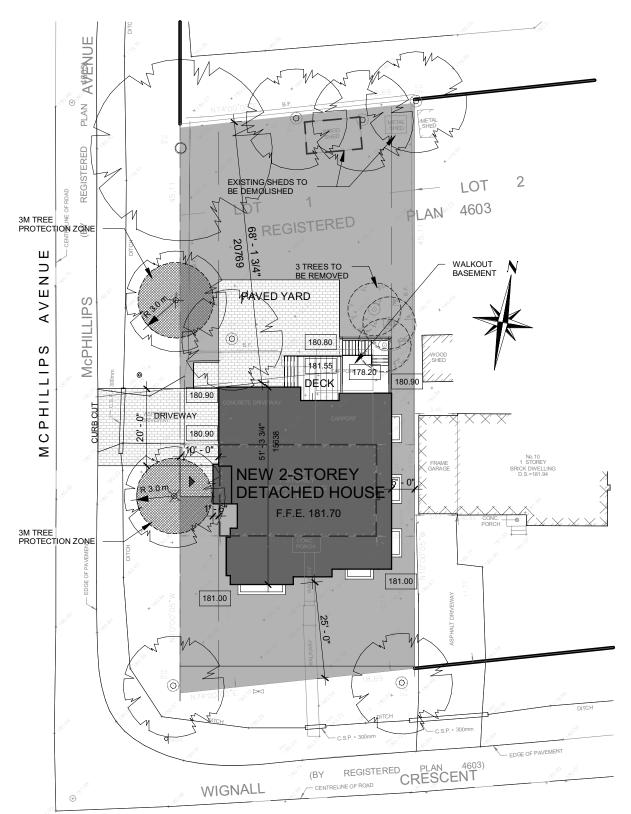
## APPENDIX "A" CONDITIONS TO BE ATTACHED TO ANY APPROVAL OF FILE A/047/21

- 1. The variance applies only to the proposed development as long as it remains.
- 2. That the variance applies only to the proposed development, in substantial conformity with the batch stamped plans attached as Appendix "B" to this Staff Report, and that the Secretary-Treasurer receive written confirmation from the Director of Planning and Urban Design or designate that this condition has been fulfilled to his or her satisfaction.
- 3. Submission of a Tree Assessment and Preservation Plan, prepared by a qualified arborist in accordance with the City's Streetscape Manual (2009), as amended, to be reviewed and approved by the Director of Planning and Urban Design, or their designate, and that the Secretary-Treasurer receive written confirmation that this condition has been fulfilled to the satisfaction of the Director of Planning and Urban Design, or their designate.
- 4. That prior to the commencement of construction or demolition, tree protection be erected and maintained around all trees on site, including street trees, in accordance with the City's Streetscape Manual (2009), as amended, and inspected by Tree Preservation Technician, or their designate to the satisfaction of the Director of Planning and Urban Design, or their designate.
- 5. That tree replacements be provided and/or tree replacement fees be paid to the Director of Planning and Urban Design, or their designate, if required, in accordance with the Tree Assessment and Preservation Plan, and that the Secretary-Treasurer receive written confirmation that this condition has been fulfilled to the satisfaction of the Director of Planning and Urban Design, or their designate.
- 6. Submission of a detailed Siting, Lot Grading, and Servicing Plan stamped by a Professional Engineer/Ontario Land Survey/Landscape Architect to be reviewed and approved by the Director of Engineering, or their designate, and that the Secretary-Treasurer receive written confirmation that this condition has been fulfilled to the satisfaction of the Director of Planning and Urban Design, or their designate.

CONDITIONS PREPARED BY:

Aleks Todorovski, Planner, Zoning and Special Projects


# APPENDIX "B" PLANS TO BE ATTACHED TO ANY APPROVAL OF FILE A/047/21



WIGNALL CRESCENT

⊕∞

1) SITE PLAN
1:300



## SITE STATISTICS


ZONING CATOGORY: R1 LOT AREA: 9027.35 SF NET LOT AREA: 7813.68 SF

DESCRIPTION	REQUIRED/ PERMITTED	PROPOSED
LOT COVERAGE	35 % MAX.	23.43%
FLOOR SPACE INDEX	0.45 MAX.	0.499
FRONT YARD	25' MIN.	25'
SIDE YARD	6' MIN.	6'
FLANKAGE YARD	10' MIN.	10'
REAR YARD	25' MIN.	68'-1 1/2"
DEPTH	16.8m MAX.	15.64m
HEIGHT	9.8m MAX.	9.8 m

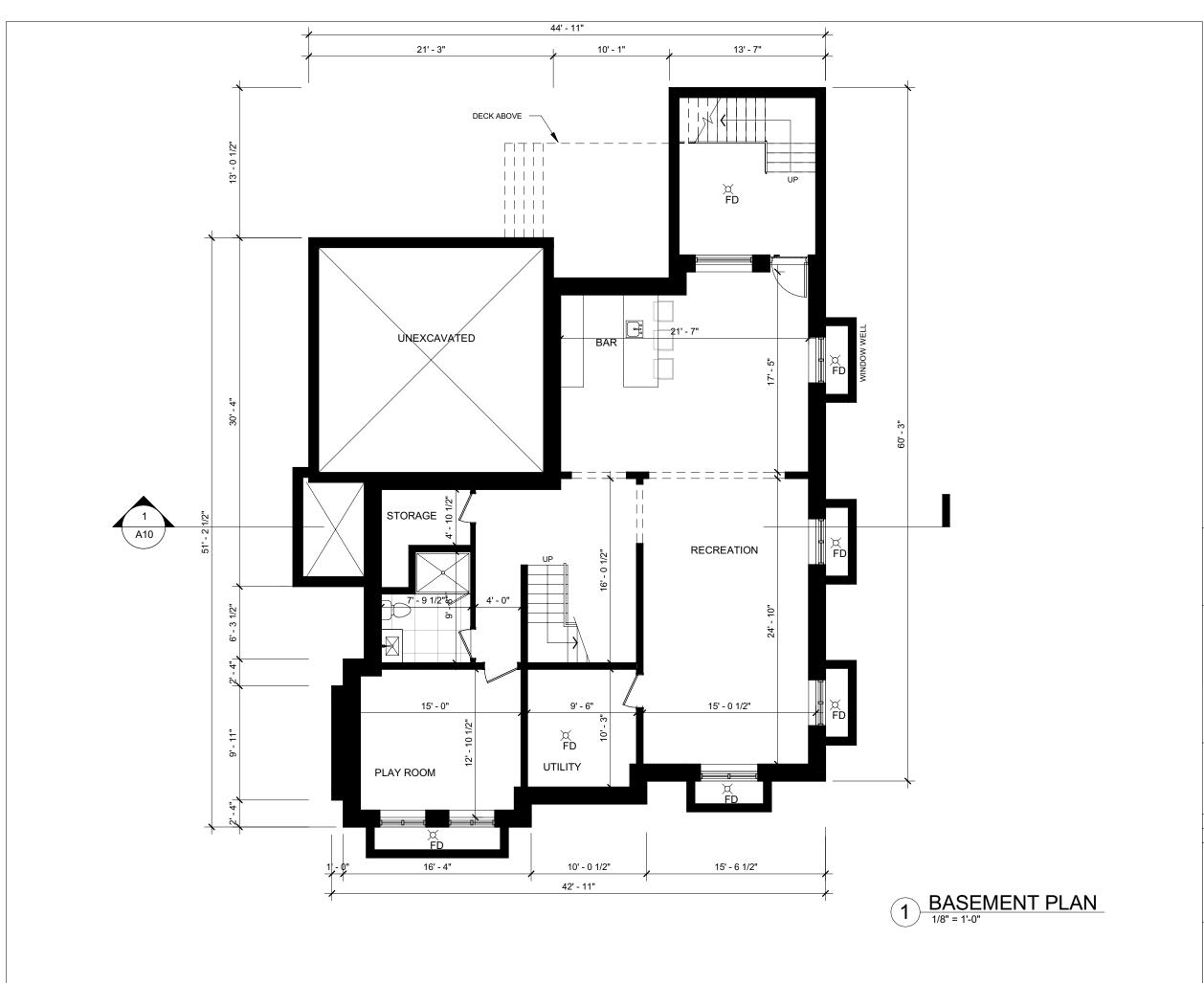
## GROSS FLOOR AREA (GFA)\*


FLOOR	GFA
GROUND FLOOR	2,044 SF
SECOND FLOOR	1,854 SF
TOTAL	3,898 SF*
BASEMENT	1,631 SF

\* GFA INCLUDES GARAGE AREA



	2021/06/22	REISSUED FOR C.O.A.			SW
0.	Date:	Issued/Revision:			Ву
Pı	oject :		Date :	Project	No
PF	RIVATE RESID	DENCE	Issue Date		
12 WIGNALL CRESCENT MARKHAM ONTARIO		Scale :	AND 21	006	
		As indicated			
Drawing Name :		Drawn by :	Drawin	g No	
_		G	S.W.		
SITE PLAN		Checked by:	A1		
			H.W.		





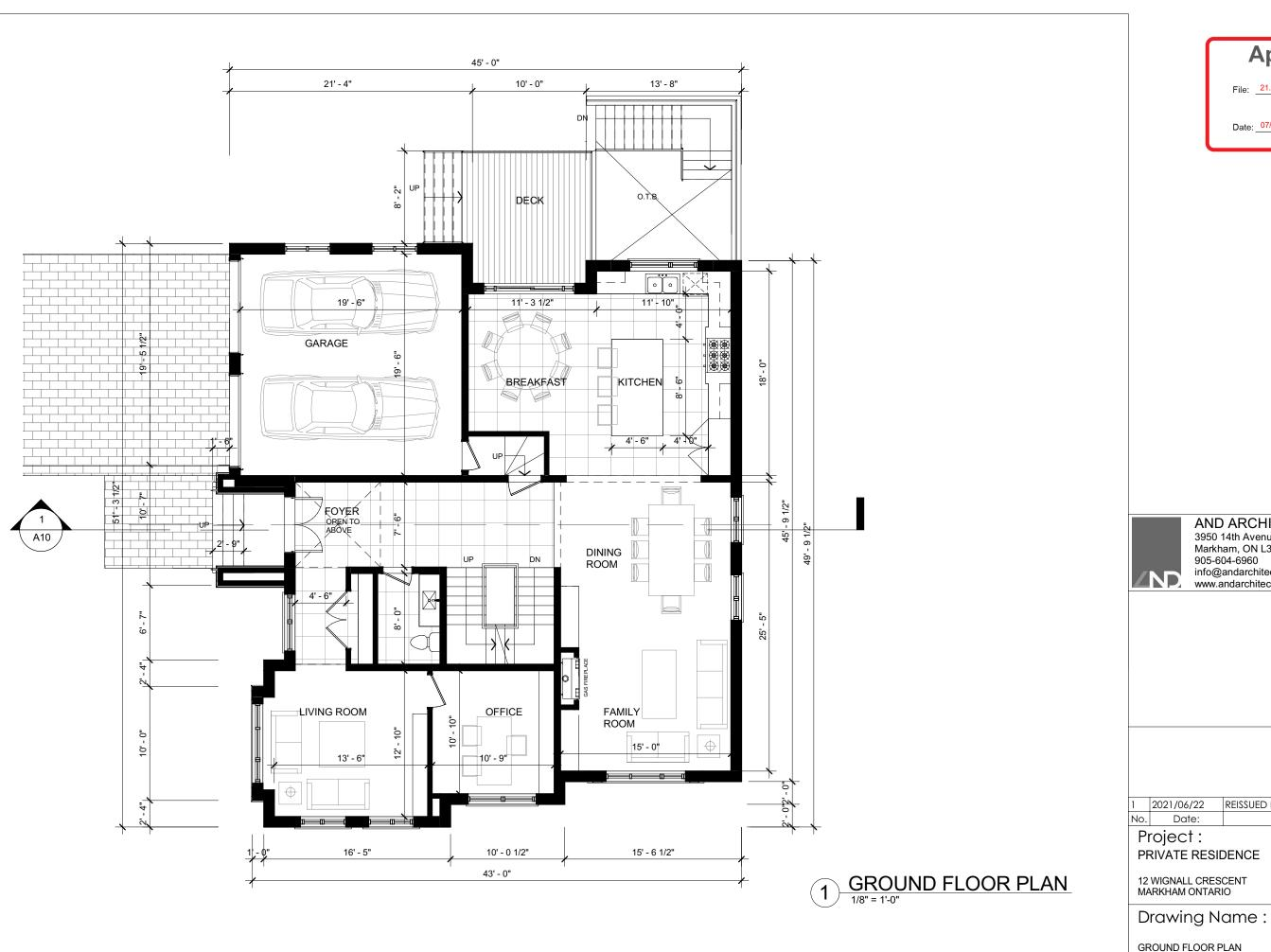



REISSUED FOR C.O.A. 2021/06/22 SW No. Date: Issued/Revision: Ву Project: Date: Project No PRIVATE RESIDENCE Issue Date Scale: 12 WIGNALL CRESCENT MARKHAM ONTARIO AND 21006 1/8" = 1'-0" Drawn by: Drawing No Drawing Name: S.W.

BASEMENT PLAN

Checked by:

H.W.







Scale:

Drawn by:

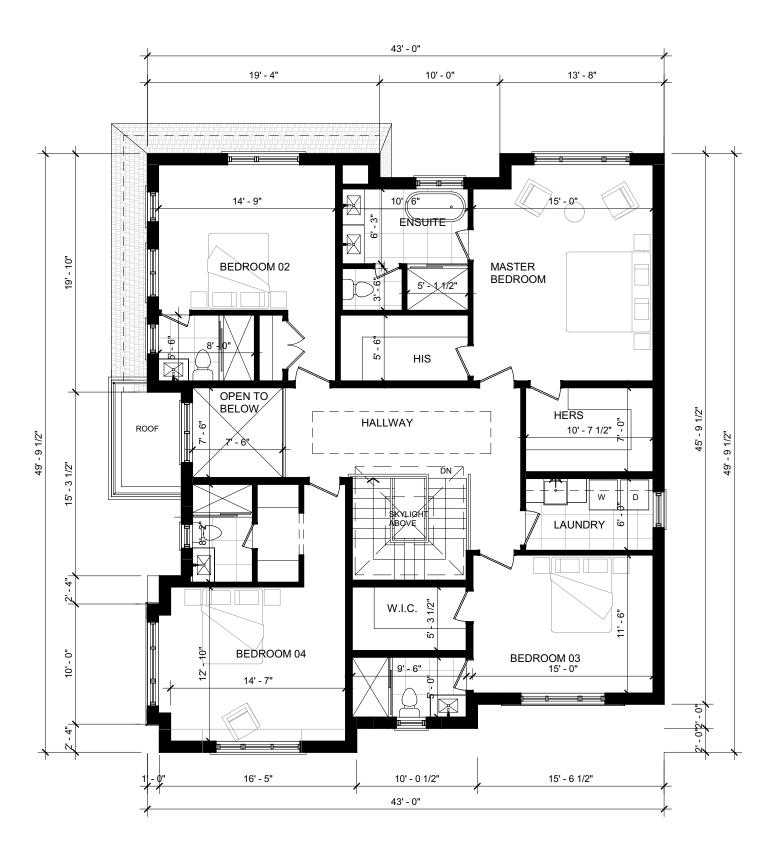
1/8" = 1'-0"

S.W. Checked by:

H.W.


AND 21006

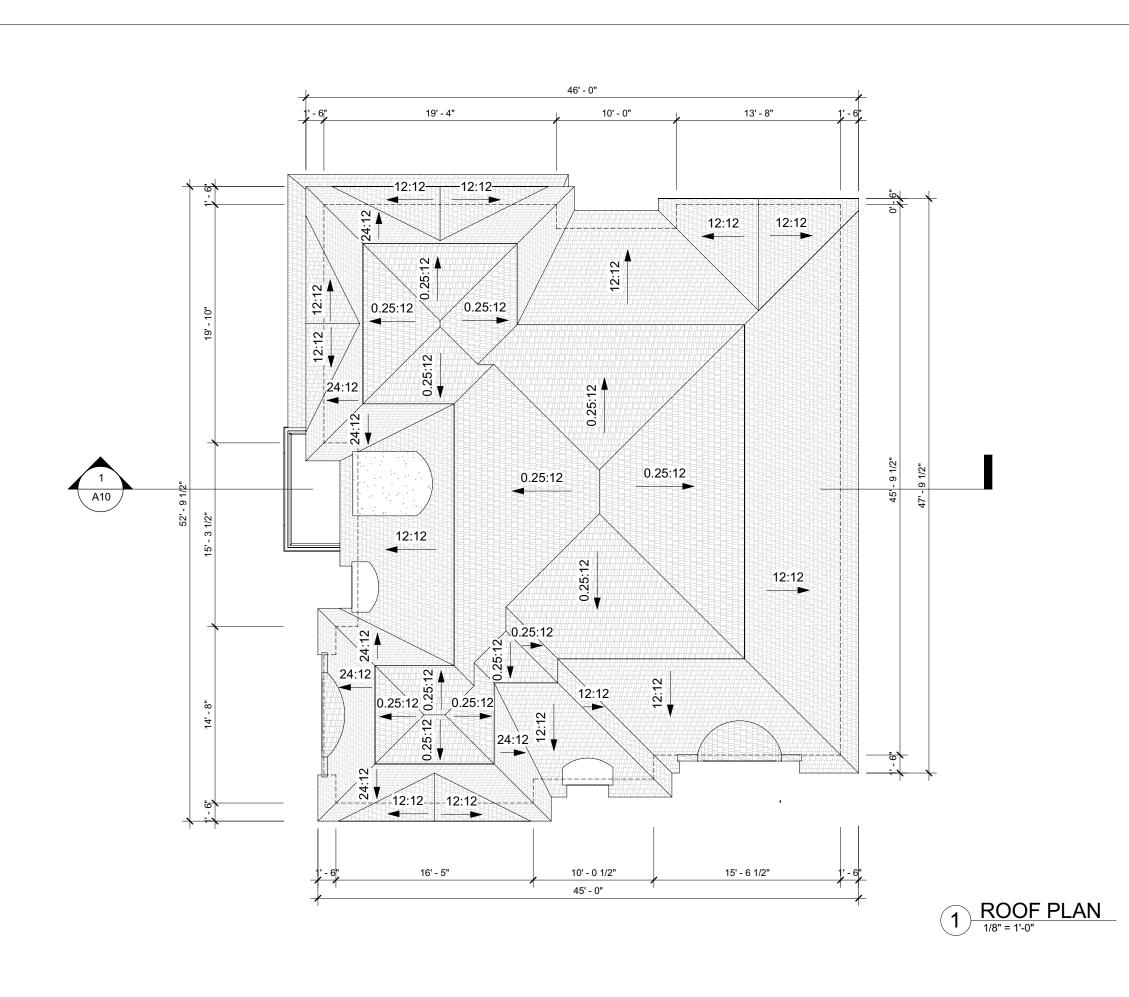
Drawing No
















 1
 2021/06/22
 REISSUED FOR C.O.A.
 SW

 No.
 Date:
 Issued/Revision:
 By

 Project:
 Date:
 Project No

 Project No

 Issue Date


 Scale:
 AND 21006

 MARKHAM ONTARIO
 1/8" = 1'-0"

Drawing Name:

| Drawing Name | Drawing No Author | A5

Checker

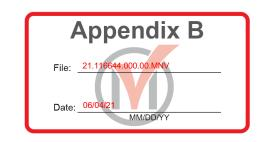






/ND	AND ARCHITECTURE INC. 3950 14th Avenue, Suite 609 Markham, ON L3R 0A9 905-604-6960 info@andarchitectureinc.com www.andarchitecture.ca		

	2021/06/22	REISSUED FOR C.O.A.			SW
ο.	Date:	Issued/Revision:			Ву
Pı	oject :		Date :	Project	No
PF	RIVATE RESID	DENCE	Issue Date		
12 WIGNALL CRESCENT MARKHAM ONTARIO		Scale :	AND 21	006	
		1/8" = 1'-0'			
Drawing Name :		Drawn by :	Drawin	ıg No	
		Author			
WEST ELEVATION		Checked by:	A6		
		Checker			





# **SOUTH ELEVATION**

1/8" = 1'-0"



Project:
PRIVATE RESIDENCE
12 WIGNALL CRESCENT
MARKHAM ONTARIO

Drawing Name: SOUTH ELEVATION

Date: Drawn by:
04/12/21 Author
Scale: Checked by:

Checker

Project No

AND 21006

Drawing No :





## **EAST ELEVATION**



Project:
PRIVATE RESIDENCE
12 WIGNALL CRESCENT
MARKHAM ONTARIO

Drawing Name : EAST ELEVATION

Date: Drawn by:
04/12/21 Author
Scale: Checked by:

Checker

1/8" = 1'-0"

by: Project No
AND 21006

Drawing No :





**NORTH ELEVATION** 

AND ARCHITECTURE INC.
3950 14th Avenue, Suite 609
Markham, ON L3R 0A9
T: 905-604-6960
E: info@andarchitectureinc.com
www.andarchitecture.ca

Project:

PRIVATE RESIDENCE
12 WIGNALL CRESCENT
MARKHAM ONTARIO

Drawing Name:

 Date :
 Drawn by :

 04/12/21
 Author

 Scale :
 Checked by :

Checker

1/8" = 1'-0"

Project No
AND 21006

Drawing No :

**APPENDIX "C"** 

STAFF REPORT: MAY 31, 2021

## Memorandum to the City of Markham Committee of Adjustment

May 31, 2021

File: A/047/21

Address: 12 Wignall Crescent – Markham, ON

Applicant: Ying Shuo Liu

Agent: AND Architecture Inc. (Sam Wu)

Hearing Date: June 9, 2021

The following comments are provided on behalf of the East Team.

The applicant is requesting relief from the following "Residential One (R1)" zone requirements under By-law 1229, as amended, as it relates to a two-storey detached dwelling. The requested variance is to permit:

#### a) By-law 99-90, Sec. 1.2(vi):

a maximum floor area ratio of 54.03%, whereas the By-law permits a maximum floor area ratio of 45.0%; and

#### **BACKGROUND**

#### **Property Description**

The 838.67 m² (9,027.35 ft²) subject property is a corner lot located at the northeast corner of McPhillips Avenue and Wignall Crescent, north of the Milne Dam Conservation Park, south of Highway 7 East, and west of Markham Road. The subject property is rectangular in shape, and is developed with an existing one-storey dwelling.

The property is located within an established residential neighbourhood which contains a mix of one and two-storey detached dwellings, with mature trees and vegetation a predominant characteristic of the surrounding area. The neighbourhood is undergoing a transition with several examples of newer dwellings being redeveloped as infill development. Residential dwellings within the area, and along McPhillips Avenue and Wignall Crescent vary in their overall scale, mass, and size. Residential properties within the neighbourhood range in size, with lot areas between approximately 348.39 m² (3,750.0 ft²) to 2,873.21 m² (30,927.0 ft²). Approximate lot areas along Wignall Crescent range between 721.86 m² (7,770.0 ft²) and 2,423.47 m² (26,086.0 ft²).

Surrounding land uses include:

- Commercial land uses which abut the property to the north, along Highway
   7 East;
- Residential land uses to the east and south; and
- Commercial and residential land uses to the west of the property, across McPhillips Avenue.

#### **Proposal**

The applicant is proposing to demolish the existing detached dwelling to construct a new two-storey detached dwelling. Including the attached two car garage, the dwelling would have a first floor area of 202.53 m<sup>2</sup> (2,180.0 ft<sup>2</sup>), a second floor area of 189.71 m<sup>2</sup> (2,042.0 ft<sup>2</sup>), for a total gross floor area of 392.24 m<sup>2</sup> (4,222.0 ft<sup>2</sup>).

#### Official Plan and Zoning

Official Plan 2014 (partially approved on Nov 24/17, and further updated on April 9/18)

The subject property is designated "Residential Low Rise", which provides for low rise housing forms including single detached dwellings. Section 8.2.3.5 of the Official Plan outlines development criteria for the "Residential Low Rise" designation with respect to height, massing and setbacks. This criteria is established to ensure that the development is appropriate for the site and generally consistent with the zoning requirements for adjacent properties and properties along the same street. In considering applications for development approval in a "Residential Low Rise" area, which includes variances, infill development is required to meet the general intent of these development criteria. Regard shall also be had for retention of existing trees and vegetation, and the width of proposed garages and driveways.

#### Zoning By-Law 1229

The subject property is zoned "Residential One (R1)" under By-law 1229, as amended, which permits one single detached dwelling per lot.

#### Residential Infill Zoning By-law 99-90

The subject property is also subject to the Residential Infill Zoning By-law 99-90. The intent of this By-law is to ensure the built form of new residential construction will maintain the character of existing neighbourhoods. It specifies development standards for building depth, garage projection, garage width, floor area ratio, height, and number of storeys. The proposed development does not comply with the maximum floor area ratio requirement.

### Zoning Preliminary Review (ZPR) Undertaken

The applicant completed a ZPR to confirm the initial variances required for the proposed development. In working with staff, the applicant submitted revised drawings on May 18, 2021 which removed the variance request relating to a porch encroachment into the (exterior) side yard in order to provide a protection zone of 3.0 m (9.84 ft) from trees located within the municipal boulevard along McPhillips Avenue. The applicant has not completed a ZPR for the revised drawings. Consequently, it is the applicant's responsibility to ensure that the application has accurately identified all the variances to the By-law required for the proposed development. If the variance request in this application contains errors, or if the need for additional variances is identified during the Building Permit review process, further variance application(s) may be required to address any non-compliances with the By-law.

#### **COMMENTS**

The *Planning Act, R.S.O. 1990, c. P.13, as amended* states that four tests must be met in order for a variance to be granted by the Committee of Adjustment ("the Committee"):

- a) The variance must be minor in nature;
- b) The variance must be desirable, in the opinion of the Committee, for the appropriate development or use of land, building or structure;
- c) The general intent and purpose of the Zoning By-law must be maintained;
- d) The general intent and purpose of the Official Plan must be maintained.

#### **Increase in Maximum Floor Area Ratio**

The applicant is requesting relief to permit a floor area ratio of 54.03%, whereas the Bylaw permits a maximum floor area ratio of 45.0%. The variance will facilitate the construction of a two-storey detached dwelling with a floor area of 392.24 m² (4,222.0 ft²), whereas the By-law permits a detached dwelling with a maximum floor area of 326.66 m² (3,516.14 ft²).

Floor area ratio is a measure of the interior floor area of the dwelling as a percentage of the net lot area; however, it is not a definitive measure of the mass of the dwelling. In considering that the proposed floor area ratio may be appropriate, one must also have regard and consideration for other By-law requirements and permissions for properties zoned "Residential One (R1)". While the proposed increase in floor area ratio may be a greater request than other nearby infill homes have obtained variance approvals for, it is noted that the proposed dwelling would have a lot coverage of approximately 25.0%. The By-law permits a maximum lot coverage of 35.0% which means that the property owner would be permitted to build a dwelling with an additional 10.0% lot coverage, which equates to approximately 83.87 m<sup>2</sup> (902.74 ft<sup>2</sup>) in terms of a buildable space on this lot. However, a two-storey dwelling with a lot coverage of 35.0% would only be permitted if the dwelling complies with the required maximum floor area ratio of 45.0%, or 326.66 m<sup>2</sup> (3,516.14 ft<sup>2</sup>) in gross floor area, meaning that the dwelling would be required to include more "open to below" space in the event that lot coverage is maximized in order to comply with the By-law in effect. From a streetscape perspective, a dwelling could therefore be constructed with a building mass and size that is greater than what is proposed. If the requested variance is approved, this would result in an increase of 65.58 m<sup>2</sup> (705.86 ft<sup>2</sup>) from the maximum permitted floor area.

### Tree Protection & Compensation

The applicant's submitted Site Plan shows a total of six trees located on the subject property, and two boundary trees, one of which straddles the exterior side lot line, and one other which straddles both the interior side and rear lot line. Four trees are located within the municipal road allowance, with tree canopies that overhang onto the subject property.

As previously stated, the applicant initially proposed that a porch encroach 49.0" (1.25 m) into the exterior side yard. To mitigate anticipated impact to those trees located within the municipal boulevard, the applicant has worked with staff to eliminate this encroachment, and has accordingly made minor modifications to their plans (Appendix "B"). The applicant's proposal now complies with encroachment and setback requirements along the west side of the subject property. Urban Forestry staff have reviewed the proposal and are satisfied with the tree protection zone; however, staff note that should any injury or removal of trees be proposed, that the applicant must apply for and obtain a tree permit to injure or remove. In the event of any approval, staff recommend that the Committee adopt tree related conditions as detailed in Appendix "A", to ensure the appropriate protection, and compensation is provided.

#### PUBLIC INPUT SUMMARY

Five written submissions from area residents were received as of May 31, 2021 in support of the proposed development.

It is noted that additional information may be received after the writing of the report, and the Secretary-Treasurer will provide information on this at the meeting.

#### CONCLUSION

Planning staff have reviewed the application, and given the proposed development would meet all other zoning provisions, including the maximum lot coverage, maximum building depth, and minimum yard setbacks, staff are of the opinion that the proposed infill development would be compatible in terms of its permitted scale, size and use. Staff recommend that the Committee satisfy themselves as to whether the requested increase in floor area ratio meets the four tests under Section 45(1) of the *Planning Act*. Staff also recommend that the Committee consider public input in reaching a decision.

The onus is ultimately on the applicant to demonstrate why they should be granted relief from the requirements of the zoning by-law, and how they satisfy the tests of the *Planning Act* required for the granting of minor variances.

Please see Appendix "A" for conditions to be attached to any approval of this application.

#### **APPENDICES**

Appendix "A" – Conditions of Approval Appendix "B" – Plans

PREPARED BY:

Aleks Todorovski, Planner, Zoning and Special Projects

REVIEWED BY:

Stacia Muradali, Development Manager, East District

## APPENDIX "A" CONDITIONS TO BE ATTACHED TO ANY APPROVAL OF FILE A/047/21

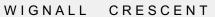
- 1. The variances apply only to the proposed development as long as it remains.
- 2. That the variances apply only to the subject development, in substantial conformity with the batch stamped plans attached as Appendix "B" to this Staff Report, and that the Secretary-Treasurer receive written confirmation from the Director of Planning and Urban Design or designate that this condition has been fulfilled to his or her satisfaction.
- 3. Submission of a Tree Assessment and Preservation Plan, prepared by a qualified arborist in accordance with the City's Streetscape Manual (2009), as amended, to be reviewed and approved by the City, and that the Secretary-Treasurer receive written confirmation from Tree Preservation Technician or Director of Operations that this condition has been fulfilled to his/her satisfaction, and that any detailed Siting, Lot Grading and Servicing Plan required as a condition of approval reflects the Tree Assessment and Preservation Plan.
- 4. That prior to the commencement of construction or demolition, tree protection be erected and maintained around all trees on site, including street trees, in accordance with the City's Streetscape Manual (2009), as amended, and inspected by City Staff to the satisfaction of the Tree Preservation Technician or Director of Operations.
- 5. That tree replacements be provided and/or tree replacement fees be paid to the City if required in accordance with the Tree Assessment and Preservation Plan, and that the Secretary-Treasurer receive written confirmation that this condition has been fulfilled to the satisfaction of the Tree Preservation Technician or Director of Operations.


CONDITIONS PREPARED BY:

Aleks Todorovski, Planner, Zoning and Special Projects

# APPENDIX "B" PLANS TO BE ATTACHED TO ANY APPROVAL OF FILE A/047/21







## SITE STATISTICS

ZONING CATOGORY: R1 LOT AREA: 9027.35 SF NET LOT AREA: 7813.68 SF

DESCRIPTION	REQUIRED/ PERMITTED	PROPOSED
LOT COVERAGE	35 % MAX.	24.58%
FLOOR SPACE INDEX	0.45 MAX.	0.54
FRONT YARD	25' MIN.	25'
SIDE YARD	6' MIN.	6'
FLANKAGE YARD	10' MIN.	10'
REAR YARD	25' MIN.	67'-3 3/4"
DEPTH	16.8m MIN.	16.71m
HEIGHT	9.8m MAX.	9.8 m

## GROSS FLOOR AREA (GFA)\*

FLOOR	GFA
GROUND FLOOR	2,180 SF
SECOND FLOOR	2,042 SF
TOTAL	4,222 SF*
BASEMENT	1,753 SF

<sup>\*</sup> GFA INCLUDES GARAGE AREA



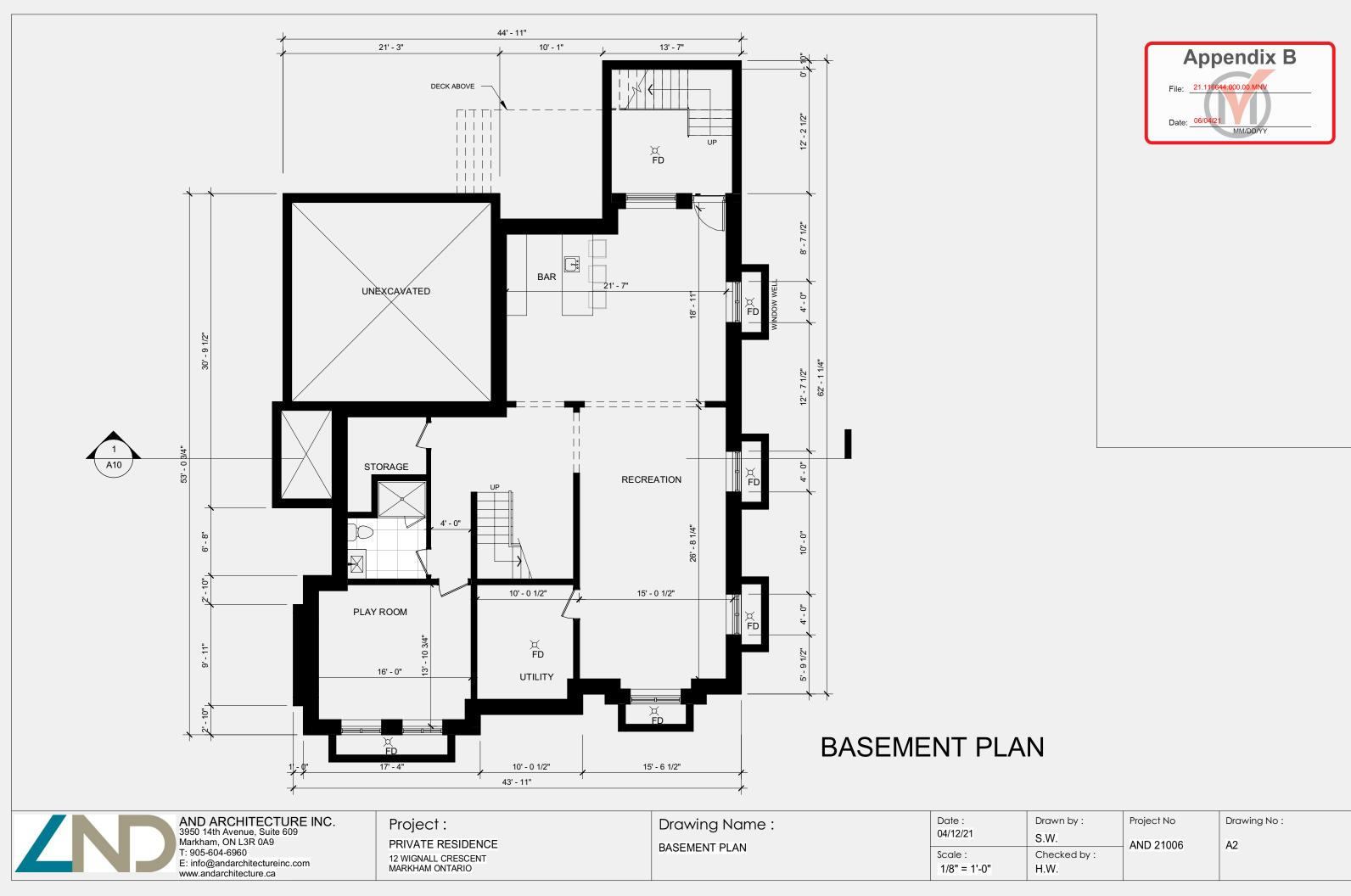
Project:
PRIVATE RESIDENCE
12 WIGNALL CRESCENT
MARKHAM ONTARIO

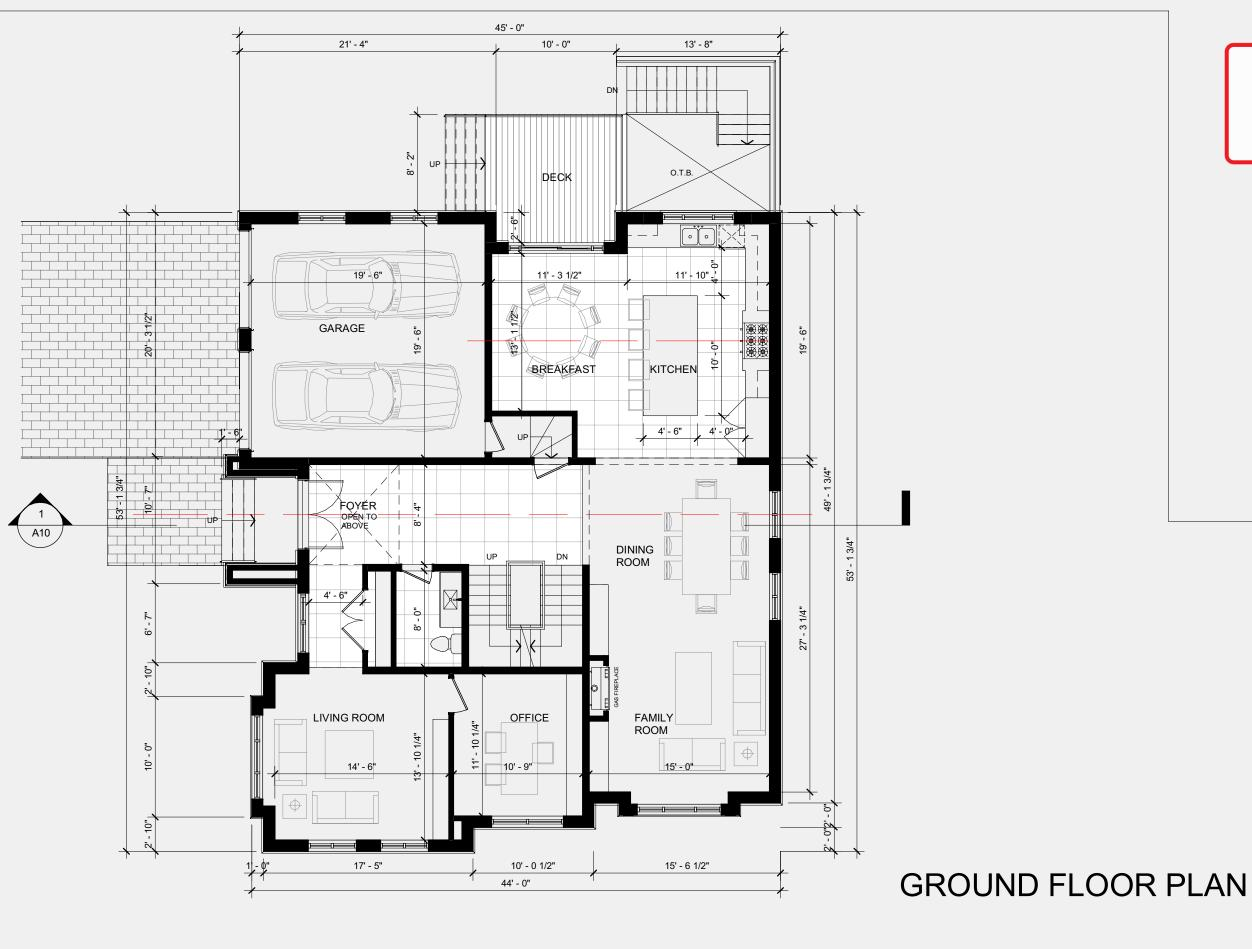
Drawing Name : SITE PLAN

Date:
Drawn by:
S.W.
Scale:
Checked by:
H.W.

Project No
AND 21006

Drawing No :







www.andarchitecture.ca

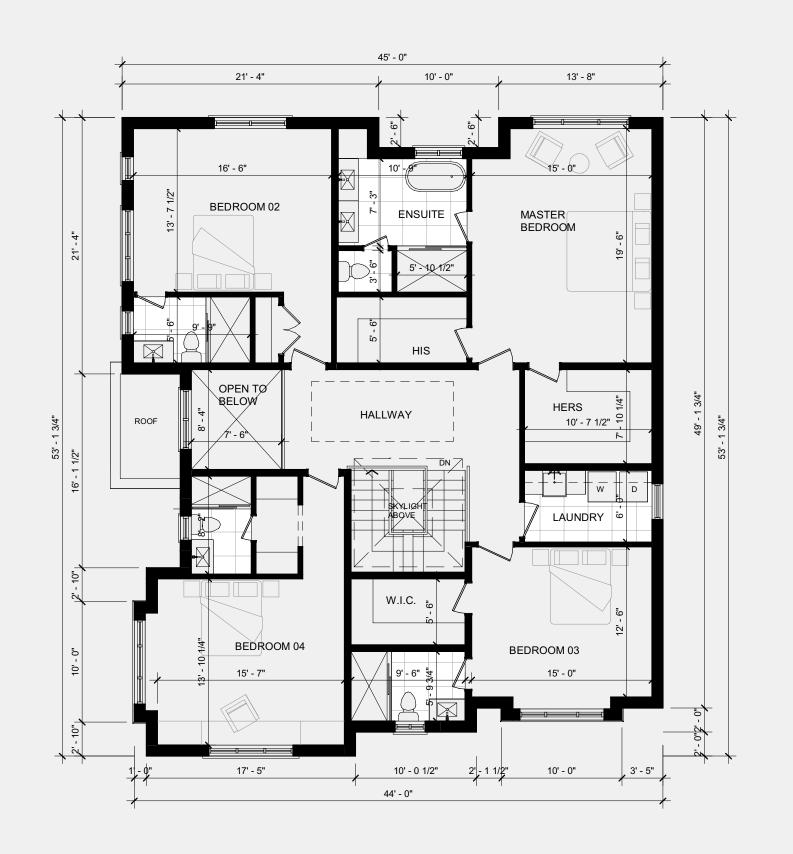
AND ARCHITECTURE INC. 3950 14th Avenue, Suite 609 Markham, ON L3R 0A9 T: 905-604-6960 E: info@andarchitectureinc.com

Project:

PRIVATE RESIDENCE 12 WIGNALL CRESCENT MARKHAM ONTARIO

Drawing Name: **GROUND FLOOR PLAN**  Date: Drawn by: 04/12/21 S.W. Scale: Checked by: 1/8" = 1'-0" H.W.

Project No AND 21006 Drawing No: А3





## SECOND FLOOR PLAN



Project:
PRIVATE RESIDENCE
12 WIGNALL CRESCENT
MARKHAM ONTARIO

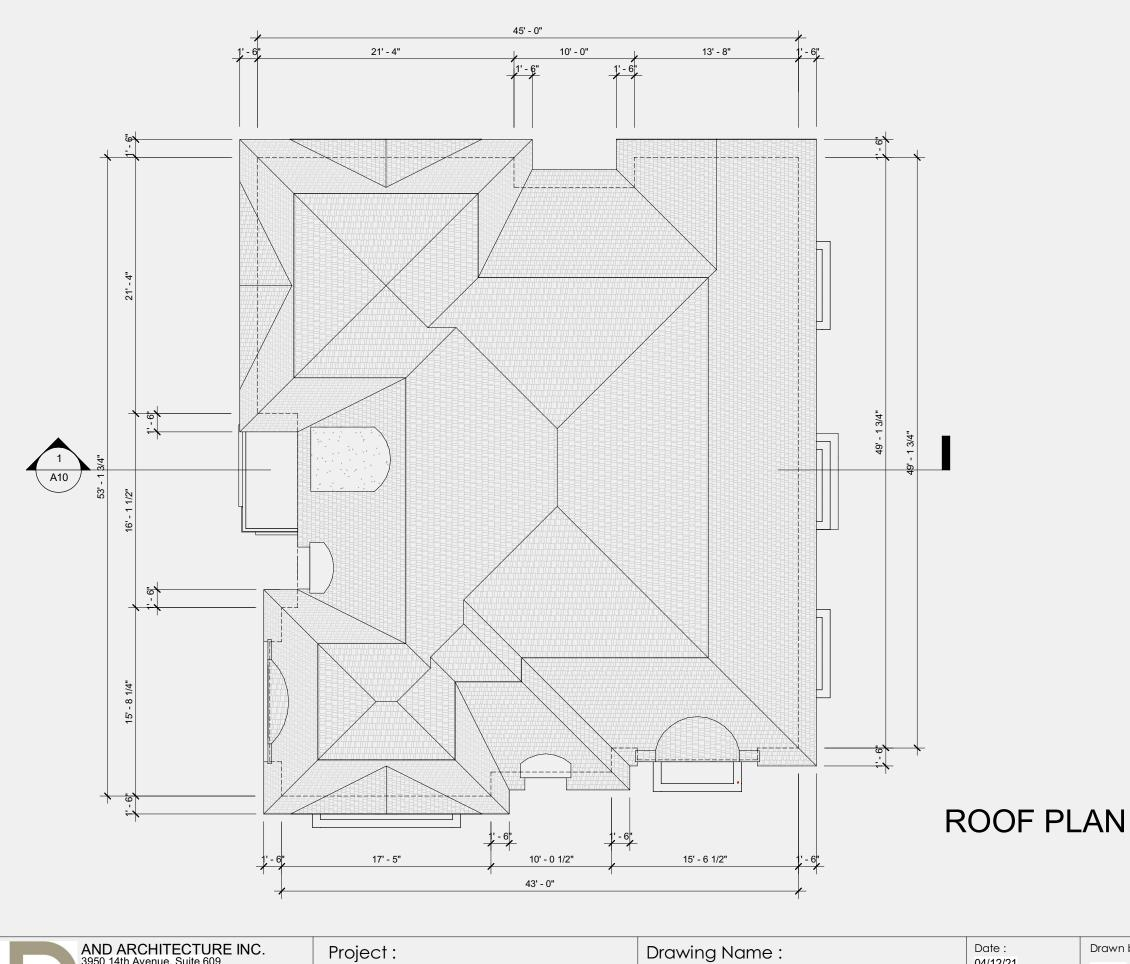
Drawing Name: SECOND FLOOR PLAN


Date: Drawn by: S.W.

Scale: Checked by: H.W.

Project No D
AND 21006 A

Drawing No:







PRIVATE RESIDENCE 12 WIGNALL CRESCENT MARKHAM ONTARIO

**ROOF PLAN** 

Date : 04/12/21	Drawn by :
	· · · · · ·
04/12/21	Author
Scale:	Checked by:
1/8" = 1'-0"	Checker

Project No Drawing No:

AND 21006





# **WEST ELEVATION**



Project:
PRIVATE RESIDENCE
12 WIGNALL CRESCENT
MARKHAM ONTARIO

Drawing Name: WEST ELEVATION

Date: Drawn by:
04/12/21 Author
Scale: Checked by:

Checker

1/8" = 1'-0"

Project No
AND 21006

Drawing No :





# **SOUTH ELEVATION**

1/8" = 1'-0"



Project:
PRIVATE RESIDENCE
12 WIGNALL CRESCENT
MARKHAM ONTARIO

Drawing Name:

Date: Drawn by:
04/12/21 Author
Scale: Checked by:

Checker

Project No
AND 21006

Drawing No :

Α7





## **EAST ELEVATION**



Project:
PRIVATE RESIDENCE
12 WIGNALL CRESCENT
MARKHAM ONTARIO

Drawing Name:

Date: Drawn by:
04/12/21 Author
Scale: Checked by:

Checker

1/8" = 1'-0"

Project No
- AND 21006

Drawing No :





**NORTH ELEVATION** 

AND ARCHITECTURE INC.
3950 14th Avenue, Suite 609
Markham, ON L3R 0A9
T: 905-604-6960
E: info@andarchitectureinc.com
www.andarchitecture.ca

Project:

PRIVATE RESIDENCE
12 WIGNALL CRESCENT
MARKHAM ONTARIO

Drawing Name : NORTH ELEVATION

Date: Drawn by:
04/12/21 Author
Scale: Checked by:

Checker

1/8" = 1'-0"

Project No

AND 21006

Drawing No:

APPENDIX "D"
MINUTES EXTRACT: JUNE 9, 2021

Committee of Adjustment Minutes Wednesday, June 9, 2021

Committee member Jeamie Reingold stated she believes the proposal meets the four tests for minor variance.

Moved By: Patrick Sampson Seconded By: Jeamie Reingold

THAT Application No A/044/21 be approved subject to conditions contained in the staff report.

#### Resolution Carried

#### 3. A/047/21

**Owner Name: YINGSHUO LIU** 

Agent Name: AND Architecture Inc. (Sam Wu)

12 Wignall Cres, Markham

**PLAN 4603 LOT 1** 

The applicant is requesting relief from the requirements of By-law 1229 as amended to permit:

### a) By-law 99-90, Section 1.2 (vi):

to permit a floor area ratio (FAR) of 54.82 percent, whereas the By-law allows a maximum floor area ratio of 45 percent;

as it relates to a proposed detached dwelling. (East District, Ward 4)

The Secretary-Treasurer introduced the application.

The agent Sam Wu appeared on behalf of the application. He indicated there is only 1 variance request. They have also obtained letters of support from some of the neighbouring residents.

Elizabeth Brown of 65 Lincoln Green Drive spoke in opposition to the application. She indicated that the propose house will now have front portion of house facing onto McPhillips Avenue. There is no other house that has similar massing on this street. She does not believe the proposal is minor and not in keeping with municipal in-fill development policies.

Committee member Tom Gutfreund asked agent to provide further information. He believes that proposal is excessive. He believes it should be kept under 50 percent.

Committee of Adjustment Minutes Wednesday, June 9, 2021

Mr. Wu indicated that the adjacent neighbour is supportive of this proposal. This proposal to re-build the house is to provide for a small family and their parents to live there.

Moved By: Tom Gutfreund Seconded By: Patrick Sampson

THAT Application No A/047/21 be deferred sine die.

#### Resolution Carried

#### 4. A/052/21

Owner Name: WASANTHAROOBY POOPALASINGIAM Agent Name: Varatha Design Associates (Ken Varatha) 45 Gracewell Rd, Markham

45 Gracewell Ru, Markilai

PLAN 65M3814 LOT 16

The applicant is requesting relief from the requirements of By-law 1229 as amended to permit:

- a) By-law 177-96, Section 6.6.3:
  - stairs and landings to encroach into the required rear yard setback a distance of 2.52 m, whereas the By-law allows stairs and landings to encroach a distance of no more than 2.0 m into the required rear yard setback;
- b) By-law 177-96, Section 6.5: one accessory dwelling unit (basement apartment), whereas the By-law permits one single family dwelling;
- c) Parking By-law 28-97, Section 3: two parking spaces, whereas the By-law requires a minimum of three parking spaces;

as it relates to proposed secondary suite (basement apartment) and walk up stairs. (East District, Ward 5)

The Secretary-Treasurer introduced the application.

Moved By: Tom Gutfreund Seconded By: Patrick Sampson

THAT Application No A/052/21 be deferred sine die.